## 2013 NJCL Ancient Geography Test

## Section A: These questions refer to Map A in your test packet.

1. Macedonia				
A. 7	B. 27	C. 31	D. 40	
2. Syria				
A. 6	B. 12	C. 38	D. 42	
3. Mauretania				
A. 12	B. 42	C. 20	D. 39	
4. Ionian Sea				
A. F	B. G	C. I	D. J	
5. Caledonia				
A. 2	B. 16	C. 19	D. 21	
6. Dalmatia				
A. 23	<b>B</b> . 41	C. 14	D. 16	
7. Hibernia				
A. 1	B. 11	C. 7	D. 35	
8. Gallia Lugdunensis				
A. 4	B. 7	C. 16	D. 28	
9. Numidia				
A. 21	B. 26	C. 43	D. 45	
10. Bithynia				
Å. 6	B. 22	C. 20	D. 37	
11. The Balearics				
A. 24	B. 25	C. 18	D. 36	
12. Baetica				
A. 5	B. 12	C. 31	D. 22	
13. Germania Superior	2.12	0.01	2.22	
A. 19	B. 32	C. 7	D. 14	
14. Noricum	<b>D</b> . 32	0.7	D. 11	
A. 22	B. 9	C. 19	D. 36	
15. Which of these contains the		0.17	<b>D</b> . 50	
A. 7	B. 8	C. 6	D. 15	
11. /	<b>D</b> . 0	0.0	D. 15	
Section B: These questions refer to Map B in your test packet.				
	<u> </u>			
16. Rome				
A. 13	B. 16	C. 17	D. 25	
17. Carthage				
A. 29	B. 32	C. 34	D. 36	
18. Sardinia		- · -		
A. a	B. b	C. d	D. f	
19. Capua				
A. 3	B. 13	C. 17	D. 19	
20. Capri	<b>D</b> . 15	0.17	<b>D</b> . 17	
A. c	B. d	C. e	D. g	
21. Brundisium	D. U	$\sim$ . $\sim$	D. 5	
A. 19	B. 24	C. 27	D. 28	
43.17			1.20	
	2013 NJCL Ancient C	beography, Page 1		

22. Messina			
A. 29	B. 32	C. 35	D. 36
23. Cumae	<b>D</b> . 52	0.55	<b>D</b> . 50
A. 20	B. 18	C. 24	D. 25
24. Which of these is in Liguria			
A. 1	B. 3	C. 5	D. 6
25. Which of these bodies of wa	ter is named after a city or	n it?	
A. A	B. B	C. C	D. I
Section C: These questions refer	to Map C in your test pac	eket.	
26. Athens			
A. 20	B. 22	C. 24	D. 31
27. Sparta	D. 22	0.21	<b>D</b> . 51
A. 27	B. 29	C. 35	D. 37
28. Troy			
A. 11	B. 18	C. 19	D. 38
29. Thebes			
A. 14	B. 21	C. 24	D. 30
30. Mt. Olympus			
A. i	B. ii	C. iii	D. vi
31. Saronic Gulf			
A. B	B. I	C. J	D. K
32. Sea of Marmara		0.5	<b>D</b> I
A. B	B.E	C. F	D. L
33. Sardis	D 17	C 10	D 20
A. 13 34. Samos	B. 17	C. 19	D. 38
A. a	B. f	С. о	D. u
35. Argos	D. 1	C. 0	D. u
A. 26	B. 28	C. 35	D. 37
36. Which of these is in the Dod		0.00	2.37
A. b	B. r	C. w	D. bb
37. Which of these cities feature	d the ancient Wonder, the		
A. 10	B. 12	C. 15	D. 33
38. Which site was a sanctuary a	and healing center of Ascle	epius?	
A. 8	B. 32	C. 34	D. 40
39. Which of these islands is clo			
A. i	B. j	C. x	D. bb
40. Which of these islands is clo			•
A. c	В. у	C. x	D. aa
Section D: Given an ancient or modern place name, pick the equivalent location.			

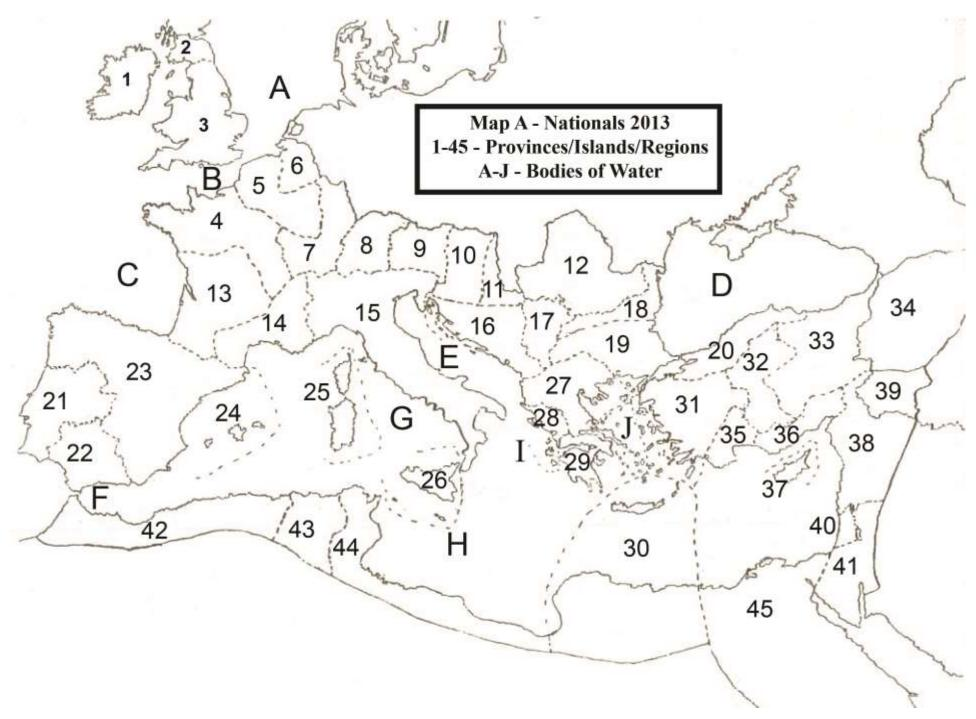
41. Ancient Genua -> Modern _			
A. Geneva	B. Genoa	C. Jerash	D. Cadiz
42. Ancient Arausio -> Modern			
A. Orange	B. Arezzo	C. Augsburg	D. Orléans
43. Ancient Gades -> Modern			
A. Geneva	B. Gloucester	C. Cartagena	D. Cadiz

2013 NJCL Ancient Geography, Page 2

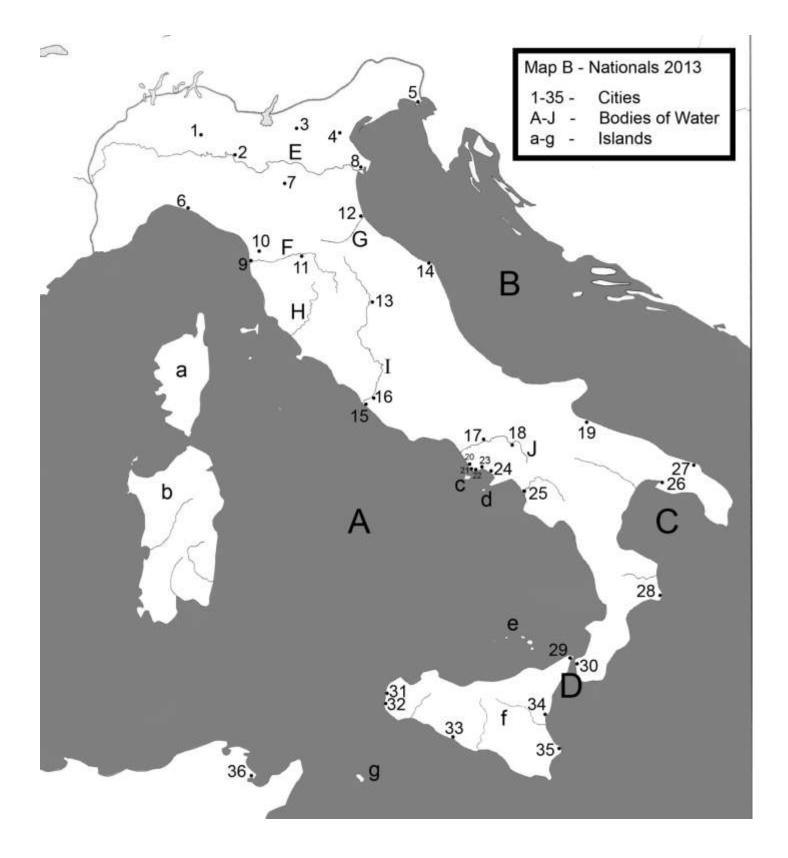
44. Ancient Smyrna -> Modern			
A. Aswan	B. Izmir	C. Sofia	D. Bergama
45. Ancient Aelia Capitolina ->		0.0011	2120184114
A. Jerusalem		C. Cartagena	D. Budapest
46. Modern Lisbon -> Ancient		e	1
	B. Lugdunum	C. Olisipo	D. Ilerda
47. Modern Colchester -> Anci	ent	-	
A. Caesaraugusta		C. Deva	D. Camulodunum
48. Modern Padua -> Ancient _			
A. Pella		C. Patavium	D. Pharsalus
49. Modern Nîmes -> Ancient			
A. Nemausus		C. Nuceria	D. Noviomagus
50. Modern Corfu -> Ancient _			
A. Kythera	B. Corcyra	C. Chios	D. Kos
Section E: General Questions			
51 All manda mana management in	waan a at to well at low dwa arts	n Domo?	
51. All roads were measured in A. Porta Nigra	B. Lapis Niger	C. Aedes Vestae	D. Milliarium Aureum
52. Which of these mountains is		C. Acues vestae	D. Miniarium Auteum
A. Graupius		C. Algidus	D. Pelion
53. Which mountains form the		C. Migidus	D. I Chon
A. Alps	B. Atlas	C. Pyrenees	D. Apennines
54. Which road originally ran to			D. Apellinies
A. Via Sacra		C. Via Appia	D. Via Popilia
55. Which road ran east from R			· · · · · · · · · · · · · · · · · · ·
A. Via Salaria	B. Via Aurelia	C. Via Popilia	D. Via Appia
56. Which of these was farthest	north?	L L	
A. Hadrian's Wall	B. Servian Wall	C. Aurelian Wall	D. Antonine Wall
57. Which of these is farthest ne			
	B. the Pillars of Hercule		D. the Pharos
58. Which of these locations in			
A. Temple of Mars Ulto		C. Temple of Venus Ger	netrix
B. Temple of Venus Vic		D. Trajan's Column	
59. What is the modern name of			
A. Black Sea	B. Sea of Marmara	C. Red Sea	D. Persian Gulf
60. What was the name of the r			
A. Umbria	B. Liguria	C. Brutium	D. Etruria
61. Magna Graecia is another n	ame for	C couthorn Italy	
A. the Peloponnesus B. the colonies along the	a Plack Son	C. southern Italy	Turkov
B. the colonies along the 62. Which of these was another		D. the western coast of T	urkey
A. Lacus Asphaltites	B. Sinus Arabicus	C. Mare Internum	D. Mare Rubrum
63. Which of these is closest to		C. Marc Internum	D. Marc Rubrulli
A. Argos	B. Pherae	C. Elis	D. Delphi
64. Which of these is on the we			D. Doipin
A. Mausoleum of Augu		C. Theater of Marcellus	
B. Mausoleum of Hadri		D. Forum Holitorium	
65. Which of these locations in			
A. Forum of Caesar	B. Forum Transitorium	C. Forum Romanum	D. Forum Boarium

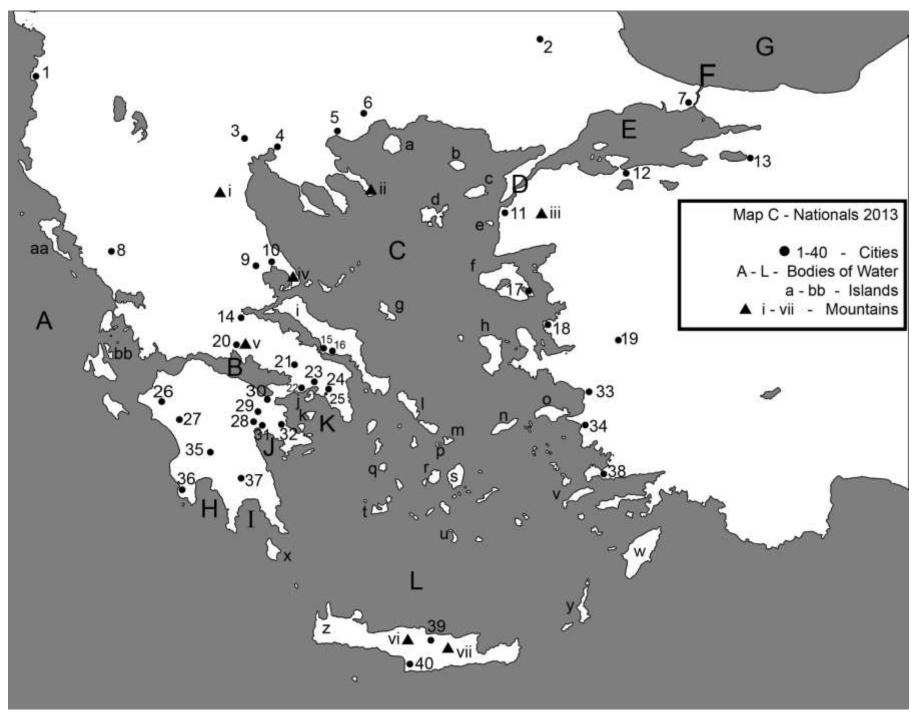
	rom the rest?	
66. Which of these locations in Rome was built farthest f A. Ara Pacis B. Pantheon	C. Trajan's Column	D. Baths of Agrippa
67. Which of these lies partially under St. Peter's Basilic.	5	D. Duills of Agrippu
A. Circus of Gaius & Nero B. Baths of Agrippa		D. Theatre of Pompey
68. Which of these can be found on the coast of the area		2
A. Tyre B. Alexandria	C. Abydos	D. Miletus
69. During the time of Trajan, what was the capital of the	•	2.1.1.1.1.1.1.1.1.1.1.1.1.1.1.1.1.1.1.1
A. Babylon B. Ctesiphon	C. Ecbatana	D. Susa
70. Which of these rivers empties into the North Sea?		
A. Arnus B. Danuvius	C. Rhenus	D. Rhodanus
71. Which of these is on or in the Bay of Naples?		
A. Capua B. Capri	C. Antium	D. Cape Ecnomus
72. Which direction would one travel to go from Benever	ntum to Verona?	-
A. North B. South	C. East	D. West
73. Which of these ancient regions of modern Turkey had	d no coastline?	
A. Bithynia B. Cilicia	C. Galatia	D. Lycia
74. The name Cyclades refers to the islands surrounding	what other island?	
A. Crete B. Euboea	C. Naxos	D. Delos
75. Which of these places in Rome was closest to the Co		
A. Arch of Gallienus B. Temple of Saturn		D. Flavian Amphitheater
76. The Temple of Venus and Rome is known for being		
A. oldest B. latest	C. biggest	D. smallest
77. Which of these is farthest east?		
A. Sarmizegethusa B. Tomi	C. Amphipolis	D. Buthrotum
78. Which of these was the first high-level aqueduct?		
A. Aqua Marcia B. Aqua Iulia		D. Aqua Claudia
70 Dut the following landmarks from the center of Dome	in order from west to east.	
79. Put the following landmarks from the center of Rome		
A. Tarpeian Rock, Arch of Titus, Arch of Consta	ntine, Arch of Severus	
A. Tarpeian Rock, Arch of Titus, Arch of Constan B. Arch of Constantine, Arch of Severus, Tarpeia	ntine, Arch of Severus n Rock, Arch of Titus	
<ul><li>A. Tarpeian Rock, Arch of Titus, Arch of Constan</li><li>B. Arch of Constantine, Arch of Severus, Tarpeia</li><li>C. Tarpeian Rock, Arch of Severus, Arch of Titus</li></ul>	ntine, Arch of Severus n Rock, Arch of Titus s, Arch of Constantine	
<ul> <li>A. Tarpeian Rock, Arch of Titus, Arch of Constant</li> <li>B. Arch of Constantine, Arch of Severus, Tarpeian C. Tarpeian Rock, Arch of Severus, Arch of Titus</li> <li>D. Arch of Severus, Tarpeian Rock, Arch of Constant</li> </ul>	ntine, Arch of Severus n Rock, Arch of Titus s, Arch of Constantine	
<ul> <li>A. Tarpeian Rock, Arch of Titus, Arch of Constant</li> <li>B. Arch of Constantine, Arch of Severus, Tarpeian C. Tarpeian Rock, Arch of Severus, Arch of Titus D. Arch of Severus, Tarpeian Rock, Arch of Constant</li> <li>80. Which city/region pair is correct?</li> </ul>	ntine, Arch of Severus n Rock, Arch of Titus s, Arch of Constantine stantine, Arch of Titus	Na kanancia
<ul> <li>A. Tarpeian Rock, Arch of Titus, Arch of Constant</li> <li>B. Arch of Constantine, Arch of Severus, Tarpeian C. Tarpeian Rock, Arch of Severus, Arch of Titus D. Arch of Severus, Tarpeian Rock, Arch of Constant</li> <li>80. Which city/region pair is correct?</li> <li>A. Aquae Sextiae/Britannia</li> </ul>	ntine, Arch of Severus n Rock, Arch of Titus s, Arch of Constantine stantine, Arch of Titus C. Caesaraugusta/Gallia	Narbonensis
<ul> <li>A. Tarpeian Rock, Arch of Titus, Arch of Constat B. Arch of Constantine, Arch of Severus, Tarpeia C. Tarpeian Rock, Arch of Severus, Arch of Titus D. Arch of Severus, Tarpeian Rock, Arch of Cons 80. Which city/region pair is correct?</li> <li>A. Aquae Sextiae/Britannia</li> <li>B. Aquae Sulis/Gallia Lugdunensis</li> </ul>	ntine, Arch of Severus n Rock, Arch of Titus s, Arch of Constantine stantine, Arch of Titus	Narbonensis
<ul> <li>A. Tarpeian Rock, Arch of Titus, Arch of Constat B. Arch of Constantine, Arch of Severus, Tarpeia C. Tarpeian Rock, Arch of Severus, Arch of Titus D. Arch of Severus, Tarpeian Rock, Arch of Cons 80. Which city/region pair is correct? A. Aquae Sextiae/Britannia B. Aquae Sulis/Gallia Lugdunensis 81. Which city/river pair is correct?</li> </ul>	ntine, Arch of Severus n Rock, Arch of Titus s, Arch of Constantine stantine, Arch of Titus C. Caesaraugusta/Gallia D. Pella/Macedonia	
<ul> <li>A. Tarpeian Rock, Arch of Titus, Arch of Constat B. Arch of Constantine, Arch of Severus, Tarpeia C. Tarpeian Rock, Arch of Severus, Arch of Titus D. Arch of Severus, Tarpeian Rock, Arch of Cons 80. Which city/region pair is correct? A. Aquae Sextiae/Britannia B. Aquae Sulis/Gallia Lugdunensis</li> <li>81. Which city/river pair is correct? A. Londinium/Tagus B. Lutetia/Sequana</li> </ul>	ntine, Arch of Severus n Rock, Arch of Titus s, Arch of Constantine stantine, Arch of Titus C. Caesaraugusta/Gallia D. Pella/Macedonia C. Massalia/Rhenus	Narbonensis D. Athens/Eurotas
<ul> <li>A. Tarpeian Rock, Arch of Titus, Arch of Constat B. Arch of Constantine, Arch of Severus, Tarpeia C. Tarpeian Rock, Arch of Severus, Arch of Titus D. Arch of Severus, Tarpeian Rock, Arch of Cons 80. Which city/region pair is correct? A. Aquae Sextiae/Britannia B. Aquae Sulis/Gallia Lugdunensis</li> <li>81. Which city/river pair is correct? A. Londinium/Tagus B. Lutetia/Sequana</li> <li>82. Which road ran north from Rome via the Pons Mulvi</li> </ul>	ntine, Arch of Severus n Rock, Arch of Titus s, Arch of Constantine stantine, Arch of Titus C. Caesaraugusta/Gallia D. Pella/Macedonia C. Massalia/Rhenus us?	D. Athens/Eurotas
<ul> <li>A. Tarpeian Rock, Arch of Titus, Arch of Constat B. Arch of Constantine, Arch of Severus, Tarpeia C. Tarpeian Rock, Arch of Severus, Arch of Titus D. Arch of Severus, Tarpeian Rock, Arch of Cons 80. Which city/region pair is correct? A. Aquae Sextiae/Britannia B. Aquae Sulis/Gallia Lugdunensis</li> <li>81. Which city/river pair is correct? A. Londinium/Tagus B. Lutetia/Sequana</li> <li>82. Which road ran north from Rome via the Pons Mulvi A. Via Nova B. Via Flaminia</li> </ul>	ntine, Arch of Severus n Rock, Arch of Titus s, Arch of Constantine stantine, Arch of Titus C. Caesaraugusta/Gallia D. Pella/Macedonia C. Massalia/Rhenus us? C. Via Egnatia	
<ul> <li>A. Tarpeian Rock, Arch of Titus, Arch of Constat B. Arch of Constantine, Arch of Severus, Tarpeia C. Tarpeian Rock, Arch of Severus, Arch of Titus D. Arch of Severus, Tarpeian Rock, Arch of Cons 80. Which city/region pair is correct? A. Aquae Sextiae/Britannia B. Aquae Sulis/Gallia Lugdunensis</li> <li>81. Which city/river pair is correct? A. Londinium/Tagus B. Lutetia/Sequana</li> <li>82. Which road ran north from Rome via the Pons Mulvi A. Via Nova B. Via Flaminia</li> <li>83. Which of these theatres was the first to be built of stored</li> </ul>	ntine, Arch of Severus n Rock, Arch of Titus s, Arch of Constantine stantine, Arch of Titus C. Caesaraugusta/Gallia D. Pella/Macedonia C. Massalia/Rhenus us? C. Via Egnatia ne?	D. Athens/Eurotas D. Via Aemilia
<ul> <li>A. Tarpeian Rock, Arch of Titus, Arch of Constat B. Arch of Constantine, Arch of Severus, Tarpeia C. Tarpeian Rock, Arch of Severus, Arch of Titus D. Arch of Severus, Tarpeian Rock, Arch of Cons 80. Which city/region pair is correct? A. Aquae Sextiae/Britannia B. Aquae Sulis/Gallia Lugdunensis</li> <li>81. Which city/river pair is correct? A. Londinium/Tagus B. Lutetia/Sequana</li> <li>82. Which road ran north from Rome via the Pons Mulvi A. Via Nova B. Via Flaminia</li> <li>83. Which of these theatres was the first to be built of sto A. Theatre of Balbus B. Theatre of Pompey</li> </ul>	ntine, Arch of Severus n Rock, Arch of Titus s, Arch of Constantine stantine, Arch of Titus C. Caesaraugusta/Gallia D. Pella/Macedonia C. Massalia/Rhenus us? C. Via Egnatia	D. Athens/Eurotas
<ul> <li>A. Tarpeian Rock, Arch of Titus, Arch of Constat B. Arch of Constantine, Arch of Severus, Tarpeia C. Tarpeian Rock, Arch of Severus, Arch of Titus D. Arch of Severus, Tarpeian Rock, Arch of Cons 80. Which city/region pair is correct? A. Aquae Sextiae/Britannia B. Aquae Sulis/Gallia Lugdunensis</li> <li>81. Which city/river pair is correct? A. Londinium/Tagus B. Lutetia/Sequana</li> <li>82. Which road ran north from Rome via the Pons Mulvi A. Via Nova B. Via Flaminia</li> <li>83. Which of these theatres was the first to be built of sto A. Theatre of Balbus B. Theatre of Pompey</li> <li>84. Which of these is in Athens?</li> </ul>	ntine, Arch of Severus n Rock, Arch of Titus s, Arch of Constantine stantine, Arch of Titus C. Caesaraugusta/Gallia D. Pella/Macedonia C. Massalia/Rhenus us? C. Via Egnatia ne? C. Theatre of Marcellus	<ul><li>D. Athens/Eurotas</li><li>D. Via Aemilia</li><li>D. Odeon of Domitian</li></ul>
<ul> <li>A. Tarpeian Rock, Arch of Titus, Arch of Constantilies.</li> <li>B. Arch of Constantine, Arch of Severus, Tarpeian C. Tarpeian Rock, Arch of Severus, Arch of Titus D. Arch of Severus, Tarpeian Rock, Arch of Constantines.</li> <li>80. Which city/region pair is correct? <ul> <li>A. Aquae Sextiae/Britannia</li> <li>B. Aquae Sulis/Gallia Lugdunensis</li> </ul> </li> <li>81. Which city/river pair is correct? <ul> <li>A. Londinium/Tagus</li> <li>B. Lutetia/Sequana</li> </ul> </li> <li>82. Which road ran north from Rome via the Pons Mulvi A. Via Nova</li> <li>B. Via Flaminia</li> <li>83. Which of these theatres was the first to be built of stor A. Theatre of Balbus</li> <li>B. Theatre of Pompey</li> </ul> <li>84. Which of these is in Athens? <ul> <li>A. Mt. Ithome</li> <li>B. Mt. Lycabettus</li> </ul> </li>	ntine, Arch of Severus n Rock, Arch of Titus s, Arch of Constantine stantine, Arch of Titus C. Caesaraugusta/Gallia D. Pella/Macedonia C. Massalia/Rhenus us? C. Via Egnatia ne? C. Theatre of Marcellus C. Mt. Taygete	D. Athens/Eurotas D. Via Aemilia
<ul> <li>A. Tarpeian Rock, Arch of Titus, Arch of Constat B. Arch of Constantine, Arch of Severus, Tarpeia C. Tarpeian Rock, Arch of Severus, Arch of Titus D. Arch of Severus, Tarpeian Rock, Arch of Cons 80. Which city/region pair is correct? A. Aquae Sextiae/Britannia B. Aquae Sulis/Gallia Lugdunensis</li> <li>81. Which city/river pair is correct? A. Londinium/Tagus B. Lutetia/Sequana</li> <li>82. Which road ran north from Rome via the Pons Mulvi A. Via Nova B. Via Flaminia</li> <li>83. Which of these theatres was the first to be built of sto A. Theatre of Balbus B. Theatre of Pompey</li> <li>84. Which of these is in Athens? A. Mt. Ithome B. Mt. Lycabettus</li> <li>85. On which body of water could one find Ravenna and</li> </ul>	ntine, Arch of Severus n Rock, Arch of Titus s, Arch of Constantine stantine, Arch of Titus C. Caesaraugusta/Gallia D. Pella/Macedonia C. Massalia/Rhenus us? C. Via Egnatia ne? C. Theatre of Marcellus C. Mt. Taygete Aquileia?	D. Athens/Eurotas D. Via Aemilia D. Odeon of Domitian D. Mt. Ossa
<ul> <li>A. Tarpeian Rock, Arch of Titus, Arch of Constat B. Arch of Constantine, Arch of Severus, Tarpeia C. Tarpeian Rock, Arch of Severus, Arch of Titus D. Arch of Severus, Tarpeian Rock, Arch of Cons 80. Which city/region pair is correct? A. Aquae Sextiae/Britannia B. Aquae Sulis/Gallia Lugdunensis</li> <li>81. Which city/river pair is correct? A. Londinium/Tagus B. Lutetia/Sequana</li> <li>82. Which road ran north from Rome via the Pons Mulvi A. Via Nova B. Via Flaminia</li> <li>83. Which of these theatres was the first to be built of sto A. Theatre of Balbus B. Theatre of Pompey</li> <li>84. Which of these is in Athens? A. Mt. Ithome B. Mt. Lycabettus</li> <li>85. On which body of water could one find Ravenna and A. Tyrrhenian Sea B. Gulf of Tarentum</li> </ul>	ntine, Arch of Severus n Rock, Arch of Titus s, Arch of Constantine stantine, Arch of Titus C. Caesaraugusta/Gallia D. Pella/Macedonia C. Massalia/Rhenus us? C. Via Egnatia ne? C. Theatre of Marcellus C. Mt. Taygete Aquileia? C. Adriatic Sea	<ul> <li>D. Athens/Eurotas</li> <li>D. Via Aemilia</li> <li>D. Odeon of Domitian</li> <li>D. Mt. Ossa</li> <li>D. Ionian Sea</li> </ul>
<ul> <li>A. Tarpeian Rock, Arch of Titus, Arch of Constantilies. Arch of Constantine, Arch of Severus, Tarpeian Rock, Arch of Severus, Tarpeian Rock, Arch of Titus D. Arch of Severus, Tarpeian Rock, Arch of Constantines. Arch of Severus, Tarpeian Rock, Arch of Constants. Arch of Severus, Tarpeian Rock, Arch of Titus D. Arch of Severus, Tarpeian Rock, Arch of Constants. A. Aquae Sextiae/Britannia B. Gulf of Tarentum Set. Near what ancient town did Diocletian build a palace</li> </ul>	ntine, Arch of Severus n Rock, Arch of Titus s, Arch of Constantine stantine, Arch of Titus C. Caesaraugusta/Gallia D. Pella/Macedonia C. Massalia/Rhenus us? C. Via Egnatia ne? C. Theatre of Marcellus C. Mt. Taygete Aquileia? C. Adriatic Sea that became the city of Spli	D. Athens/Eurotas D. Via Aemilia D. Odeon of Domitian D. Mt. Ossa D. Ionian Sea t?
<ul> <li>A. Tarpeian Rock, Arch of Titus, Arch of Constat B. Arch of Constantine, Arch of Severus, Tarpeia C. Tarpeian Rock, Arch of Severus, Arch of Titus D. Arch of Severus, Tarpeian Rock, Arch of Cons 80. Which city/region pair is correct? A. Aquae Sextiae/Britannia B. Aquae Sulis/Gallia Lugdunensis</li> <li>81. Which city/river pair is correct? A. Londinium/Tagus B. Lutetia/Sequana</li> <li>82. Which road ran north from Rome via the Pons Mulvi A. Via Nova B. Via Flaminia</li> <li>83. Which of these theatres was the first to be built of sto A. Theatre of Balbus B. Theatre of Pompey</li> <li>84. Which of these is in Athens? A. Mt. Ithome B. Mt. Lycabettus</li> <li>85. On which body of water could one find Ravenna and A. Tyrrhenian Sea B. Gulf of Tarentum</li> <li>86. Near what ancient town did Diocletian build a palace A. Salona B. Segesta</li> </ul>	ntine, Arch of Severus n Rock, Arch of Titus s, Arch of Constantine stantine, Arch of Titus C. Caesaraugusta/Gallia D. Pella/Macedonia C. Massalia/Rhenus us? C. Via Egnatia ne? C. Theatre of Marcellus C. Mt. Taygete Aquileia? C. Adriatic Sea that became the city of Spli C. Sybaris	<ul> <li>D. Athens/Eurotas</li> <li>D. Via Aemilia</li> <li>D. Odeon of Domitian</li> <li>D. Mt. Ossa</li> <li>D. Ionian Sea</li> </ul>
<ul> <li>A. Tarpeian Rock, Arch of Titus, Arch of Constat B. Arch of Constantine, Arch of Severus, Tarpeia C. Tarpeian Rock, Arch of Severus, Arch of Titus D. Arch of Severus, Tarpeian Rock, Arch of Cons 80. Which city/region pair is correct? A. Aquae Sextiae/Britannia B. Aquae Sulis/Gallia Lugdunensis</li> <li>81. Which city/river pair is correct? A. Londinium/Tagus B. Lutetia/Sequana</li> <li>82. Which road ran north from Rome via the Pons Mulvi A. Via Nova B. Via Flaminia</li> <li>83. Which of these theatres was the first to be built of sto A. Theatre of Balbus B. Theatre of Pompey</li> <li>84. Which of these is in Athens? A. Mt. Ithome B. Mt. Lycabettus</li> <li>85. On which body of water could one find Ravenna and A. Tyrrhenian Sea B. Gulf of Tarentum</li> <li>86. Near what ancient town did Diocletian build a palace A. Salona B. Segesta</li> <li>87. Which road ran from Dyrrachium to Constantinople?</li> </ul>	ntine, Arch of Severus n Rock, Arch of Titus s, Arch of Constantine stantine, Arch of Titus C. Caesaraugusta/Gallia D. Pella/Macedonia C. Massalia/Rhenus us? C. Via Egnatia ne? C. Theatre of Marcellus C. Mt. Taygete Aquileia? C. Adriatic Sea that became the city of Spli C. Sybaris	D. Athens/Eurotas D. Via Aemilia D. Odeon of Domitian D. Mt. Ossa D. Ionian Sea t?
<ul> <li>A. Tarpeian Rock, Arch of Titus, Arch of Constat B. Arch of Constantine, Arch of Severus, Tarpeia C. Tarpeian Rock, Arch of Severus, Arch of Titus D. Arch of Severus, Tarpeian Rock, Arch of Cons 80. Which city/region pair is correct? A. Aquae Sextiae/Britannia B. Aquae Sulis/Gallia Lugdunensis</li> <li>81. Which city/river pair is correct? A. Londinium/Tagus B. Lutetia/Sequana</li> <li>82. Which road ran north from Rome via the Pons Mulvi A. Via Nova B. Via Flaminia</li> <li>83. Which of these theatres was the first to be built of sto A. Theatre of Balbus B. Theatre of Pompey</li> <li>84. Which of these is in Athens? A. Mt. Ithome B. Mt. Lycabettus</li> <li>85. On which body of water could one find Ravenna and A. Tyrrhenian Sea B. Gulf of Tarentum</li> <li>86. Near what ancient town did Diocletian build a palace A. Salona B. Segesta</li> <li>87. Which road ran from Dyrrachium to Constantinople? A. Via Egnatia B. Via Domitia</li> </ul>	ntine, Arch of Severus n Rock, Arch of Titus s, Arch of Constantine stantine, Arch of Titus C. Caesaraugusta/Gallia D. Pella/Macedonia C. Massalia/Rhenus us? C. Via Egnatia ne? C. Theatre of Marcellus C. Mt. Taygete Aquileia? C. Adriatic Sea that became the city of Spli C. Sybaris C. Via Flaminia	D. Athens/Eurotas D. Via Aemilia D. Odeon of Domitian D. Mt. Ossa D. Ionian Sea t? D. Smyrna D. Via Valeria
<ul> <li>A. Tarpeian Rock, Arch of Titus, Arch of Constat B. Arch of Constantine, Arch of Severus, Tarpeia C. Tarpeian Rock, Arch of Severus, Arch of Titus D. Arch of Severus, Tarpeian Rock, Arch of Cons 80. Which city/region pair is correct? A. Aquae Sextiae/Britannia B. Aquae Sulis/Gallia Lugdunensis</li> <li>81. Which city/river pair is correct? A. Londinium/Tagus B. Lutetia/Sequana</li> <li>82. Which road ran north from Rome via the Pons Mulvi A. Via Nova B. Via Flaminia</li> <li>83. Which of these theatres was the first to be built of sto A. Theatre of Balbus B. Theatre of Pompey</li> <li>84. Which of these is in Athens? A. Mt. Ithome B. Mt. Lycabettus</li> <li>85. On which body of water could one find Ravenna and A. Tyrrhenian Sea B. Gulf of Tarentum</li> <li>86. Near what ancient town did Diocletian build a palace A. Salona B. Segesta</li> <li>87. Which road ran from Dyrrachium to Constantinople?</li> </ul>	ntine, Arch of Severus n Rock, Arch of Titus s, Arch of Constantine stantine, Arch of Titus C. Caesaraugusta/Gallia D. Pella/Macedonia C. Massalia/Rhenus us? C. Via Egnatia ne? C. Theatre of Marcellus C. Mt. Taygete Aquileia? C. Adriatic Sea that became the city of Spli C. Sybaris C. Via Flaminia	D. Athens/Eurotas D. Via Aemilia D. Odeon of Domitian D. Mt. Ossa D. Ionian Sea t? D. Smyrna D. Via Valeria

89. Where in Italy could one find well-preserved temples to both Hera and Poseidon?			
A. Puteoli	B. Paestum	C. Patavium	D. Pisa
90. Which road crossed the Ti	per at the Pons Aemilius an	nd ran to Pisa?	
A. Via Aemilia	B. Via Flaminia	C. Via Aurelia	D. Via Cassia
Be extra careful on the last que			
91. Which of these was <u>NOT</u> a			
A. Ostia	B. Piraeus	C. Corinth	D. Aquae Sextiae
92. In which of the following of	could Rome <u>NOT</u> be said to	b be located?	
A. Latium	B. Italia	C. Hesperia	D. Campania
93. Which of the following is	NOT located in Attica?		
A. the port Patrae	B. Mt. Laurion	C. Cape Sounion	D. the sacred Eleusis
94. Which of the following is	NOT located on the Atheni	an Acropolis?	
A. Erechtheion	B. Propylaea	C. Pantheon	D. Temple of Nike
95. Which of these was <u>NOT</u> i	n ancient Transalpine Gaul	?	
A. Lugdunum	B. Massilia	C. Luca	D. Alesia
96. Which of these ancient citi	es was <u>NOT</u> located in what	at is now modern Italy?	
A. Ancona	B. Italica	C. Tibur	D. Mediolanum
97. Which of these was <u>NOT</u> l	ocated in what is now mair	nland Turkey?	
A. Mytilene	B. Sardis	C. Halicarnassus	D. Miletus
98. Which of the following was <u>NOT</u> on the African continent?			
A. Leptis Magna	B. Cirta	C. Thapsus	D. Carrhae
99. Which of the following <u>CANNOT</u> be seen at or near the ruins of Delphi?			
A. Treasuries erected by the city-states of Greece			
B. A <i>tholos</i> temple built to Athena			
C. A large temple built to Hera			
D. A theatre and a stadium atop the mountain			
100. Which of the following place names does <u>NOT</u> describe the same city as the others?			
A. Epidamnus		C. Dubris	D. Durres



2013 NJCL Ancient Geography, Page 6





2013 NJCL Ancient Geography, Page 8